BOUSSOLE Monthly Cruise Report Cruise 40

March 24 – 27, 2005

Duty Chief: Guislain Bécu (guislain.becu@obs-vlfr.fr) Vessel: R/V Téthys II (Captain: Dany Deneuve)

Science Personnel: Guislain Bécu, Dominique Tailliez, Edouard Leymarie, Nicolas Duval, 3 divers Others Personnel: Stéphane Bourreau (cameraman) and 1 trainee accompanying the divers

Laboratoire d'Océanographique de Villefranche (LOV), 06238 Villefranche sur mer cedex, FRANCE



Fig 1. Cameraman (Stéphane Bourreau – JRM productions) on R/V Téthys-II (seen from the buoy).

BOUSSOLE project

ESA/ESRIN contract N° 17286/03/I-OL Deliverable from WP#400/200

December 2, 2005





Foreword

This report is part of the technical report series that is being established by the BOUSSOLE project. BOUSSOLE is funded and supported by the following Agencies and Institutions

European Space Agency





Centre National d'Etudes Spatiales, France

National Aeronautics and Space Administration of the USA



Centre National de la Recherche Scientifique, France



Institut National des Sciences de l'Univers, France



Université Pierre & Marie Curie, France



Observatoire Océanologique de Villefranche sur mer, France

Contents

- 1. Cruise Objectives
- 2. Cruise Summary
- 3. Cruise Report
- 4. Calculated Swath paths for Meris Sensor

Appendix

Cruise Objectives

Multiple SPMR profiles are to occur within 1 hour of satellite overhead passes of MERIS around solar noon, under optimal conditions: clear blue skies and flat, calm sea surface. If the sky is clear and sea conditions are reasonably calm (no whitecaps or large swell), hand held CIMEL sun photometer measurements are to be performed consecutively where possible with SPMR profiles. If sea conditions are poor but sky is good, hand held CIMEL sun photometer measurements can be made at intervals throughout the day to measure atmospheric optical thickness. A floating platform is to be used to support the SPMR Eu sensor approximately 20cm below the surface for up to 3 minutes of stable light field before a release mechanism triggers the release of the profiler to start a descent as normal. Multiple descents ideally will be started in this way and the data will be used to assess near-surface Eu extrapolation model calculations. CTD deployments are required at the start and end of the SPMR profiling day and around noon in the longer summer days or when there is a high possibility of a satellite matchup. In addition to the depth profile from the CTD, CDOM fluorometer, Chl fluorometer and AC9, seawater samples are to be collected, filtered and stored in N₂ for HPLC pigment and particule absorption spectrophotometric filter analysis in the lab. A gimbled PAR sensor positioned on the foredeck and operated from the CTD computer serves as a light field stability indicator during SPMR profiling.

For each cruise, at the end of the optics measurements on site, there will be one ctd transect between the Boussole site and the Port of Nice. This transect consists of four fixed locations on-route from Boussole and a final two station positions to be decided during the transect in order to sample on both sides of the main frontal structure between the coastal waters and Ligurian Sea. The time of day of this transect should be similar for each cruise, if possible to minimise influence of diurnal variability.

3 CNRS divers (David Luquet from LOV and Jean de Vaugelas and 1 colleague from Université de Nice) will be onboard on 25 March 2005 to take some pictures, clean and check the buoy structure under the sea surface.

Edouard Leymarie will be present on 25 March to keep on training with all the operations.

Nicolas Duval, trainee at LOV with David Antoine, will be onboard on 25 March.

Stéphane Bourreau, cameraman working at "JRM productions" will take some video sequences at quay on 24 March and onboard at Sea on 25 March 2005.

Other activities will also be performed on the buoy to download the data off the buoy and verify that everything is as expected above the waterline (the "DACNet to CISCO" cable was exchanged by SAMAR divers on 19 March 2005, and since then, the buoy communicates again). In particular, the ARGOS beacon will be exchanged, as there are no ARGOS messages any more since 02 January 2005.

Cruise Summary

The weather for the 24 March was really too bad. The ship made a U-turn when arrived at the end of Cap Ferrat as the swell was too important.

The others days, the weather was rather good, apart the fact that the sky was quite always milky and full of cirrus and fog (especially on 26 March). PAR sensor showed nevertheless that the irradiance conditions were stable enough to perform some SPMR/SMSR and CIMEL measurements.

CTD profiles were still realized with Bigelow AC9+ (s/n 147), before sending it to WETLABS for a calibration (it left on 04 April 2005 from LOV).

The PAROSCIENTIFIC pressure sensor was still unavailable (cf. BOUSSOLE #36 report); depth was again measured with a SBE39 hand held CTD fixed onto the SPMR body.

The Ultrapath operation was again realized on 25 March. Even if Hervé Claustre and Fanny Tièche recommended to leave directly to the port of Nice when this operation is finished (to preserve the samples), the 5 transect CTD profiles were still realized, as "theyr.net" forecasted very bad weather for the next days (all the operations planned for the campaign were realized, while little bit tricky when 9 persons are onboard).

Thursday 24 March 2005

Weather conditions prevented departure.

Friday 25 March 2005

Quite all the morning was dedicated to the diving operation, with some CIMEL measurements from time to time. Communication with the buoy was also established while the divers were at Sea. As the acquisition schedule of the buoy was set as to begin at 0015 and finish at 2345 (UTC), the communication was established at 1015 (UTC). 3 SPMR profiles were realized at midday, as well as another CIMEL measurement and a Secchi disk measurement. 1 CTD profile was realized in the beginning of afternoon, followed by the Ultrapath filtration a 5 CTD profiles on the Transect to port of Nice.

Saturday 26 March 2005

The atmospheric conditions were too poor to be realized some SPMR measurements, so only 2 CTD profiles were realized. Surprisingly, the Communication via CISCO bridge didn't work, Guislain Bécu had to connect the Laptop directly to the buoy to get the data.

As the eco-BB3 stopper was forgotten on the instrument the previous day, 2 CTD profiles were again realized at stations 2 and 4.

Sunday 27 March 2005

With the winter to summer time change, the ship left port of Nice at 0530 UTC which was 0730 local and no more 0630. 1 CTD profile were performed with sampling at 10 and 5 m. Surprisingly again, the CISCO connection with the buoy did work this day, so last data were retrieved. Finally, 3 SPMR/SMSR profiles were realized before the lunch and the departure to port of Nice.

Cruise Report

24 March 2005 (UTC)

Bad weather prevented departure. Stéphane Bourreau (cameraman) recorded some video sequences and performed (at quay) some interviews during instruments installation.

25 March 2005^{*}

- 0530 Departure from port of Nice.
- 0850 Arrival at BOUSSOLE site. No buoy communication at 0900.
- 0910 Divers at sea to take pictures, clean sensors and check system health beneath the surface.
- 1015 While divers at sea, buoy data retrieval via CISCO connection and CIMEL measurements 1, 2 and 3 (0925, 1007 and 1011 respectively).
- 1050 SPMR/SMSR profiles 1, 2 and 3.
- 1125 CIMEL measurement 4.
- 1140 CIMEL measurement 5.
- 1150 Secchi disk measurement 1
- 1230 CTD profile 1 (400m) with water sampling and filtration (including for Ultrapath) at 200, 100, 80, 70, 60, 50, 40, 30, 20, 10 and 5 m (end of Ultrapath filtration at 1315)
- 1340 ARGOS beacon exchanged (until 1400)
- 1400 Transect station 1 (43°25'N 7°48'E).
- 1435 CTD profile 2 (400m). Transect Station 2 (43°28'N 7°42'E).
- 1532 CTD profile 3 (400m). Transect Station 3 (43°31'N 7°37'E).
- 1627 CTD profile 4 (400m). Transect Station 4 (43°34'N 7°31'E).
- 1724 CTD profile 5 (400m). Transect Station 5 (43°37'N 7°25'E).
- 1823 CTD profile 6 (400m).
- 2000 Arrival at port of Nice.

(*) Stéphane Bourreau recorded about 90 minutes of video sequences (of all operation types) during the day.

26 March 2005

0530 Departure from port of Nice.

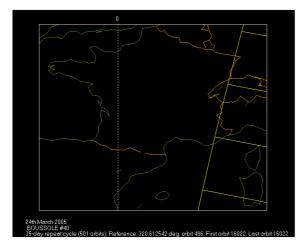
0902 CTD profile 7 with water sampling at 200, 100, 80, 70, 60, 50, 40, 30, 20, 10 and 5 m.

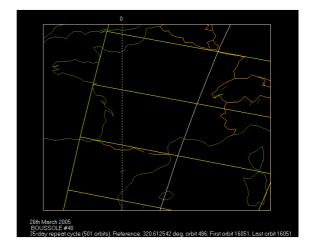
- 0915 Communication with buoy via CISCO failed, but the ship derived too much during the CTD profile.
- 1015 Communication with buoy via CISCO failed again, whereas the ship was close enough to the buoy... No other operation was attempted during this time, as the ship was turning continuously around the buoy (currents were to important to stay close to the buoy with the motor disconnected), especially that there is too much wind to operate SPMR profiler (whitecaps).
- 1238 CTD profile 8 (400m) with water sampling at 10 and 5 m (triplicate).
- 1315 always no buoy CISCO communication established...
- 1335 Direct connection to the buoy, data retrieval successful at 1415.
- 1425 Transect station 2 (43°28'N 7°42'E).
- 1531 CTD profile 9 (400m). Transect Station 4 (43°34'N 7°31'E).
- 1656 CTD profile 10 (400m). Departure to port of Nice.
- 1830 Arrival at port of Nice.

27 March 2005

- 0530 Departure from port of Nice. Local time is now 0730 since it changed during the night.
- 0850 Arrival at BOUSSOLE site.
- 0903 CTD profile 11 (400m) with water sampling at 10 and 5 m (triplicate).
- 0915 Communication with buoy via CISCO bridge successful (!).
- 0950 SPMR/SMSR profiles 4, 5 and 6.
- 1030 Departure to port of Nice during the lunch.
- 1400 Arrival to port of Nice.

Calculated Swath paths for MERIS Sensor (ESOV Software)





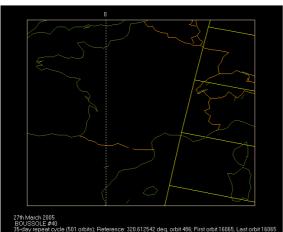
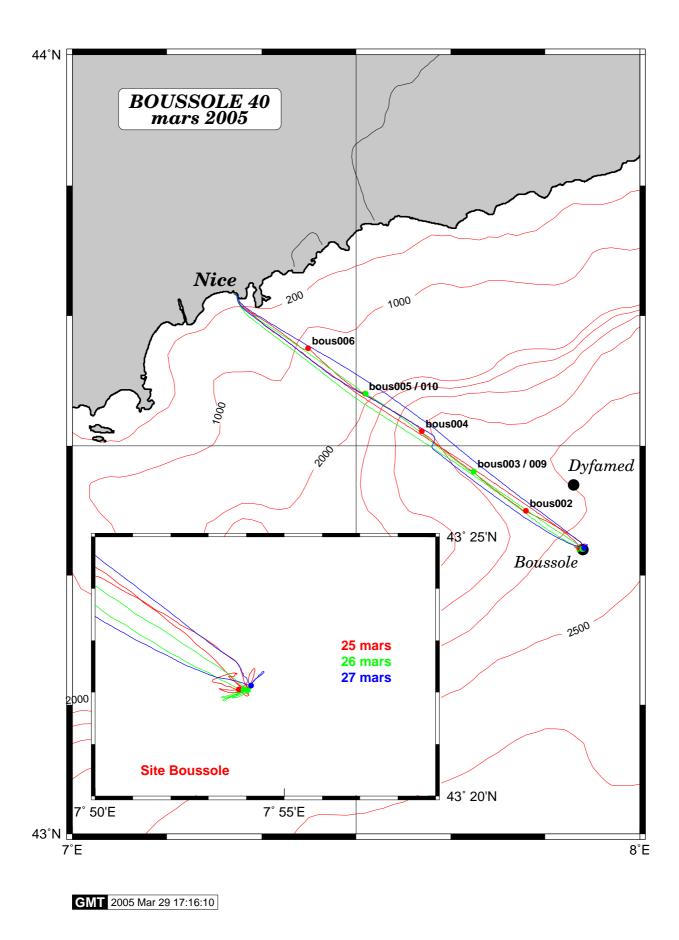
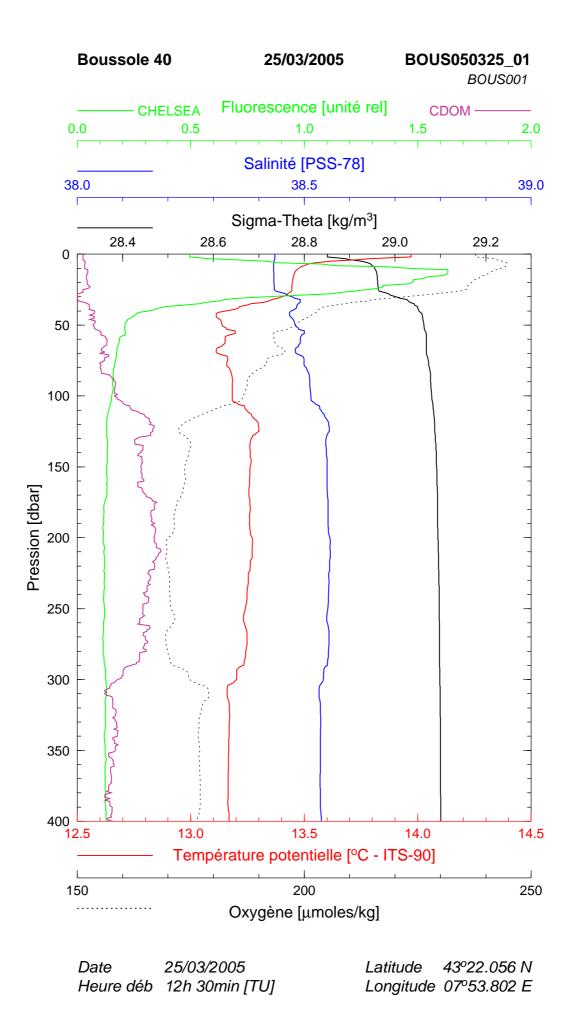


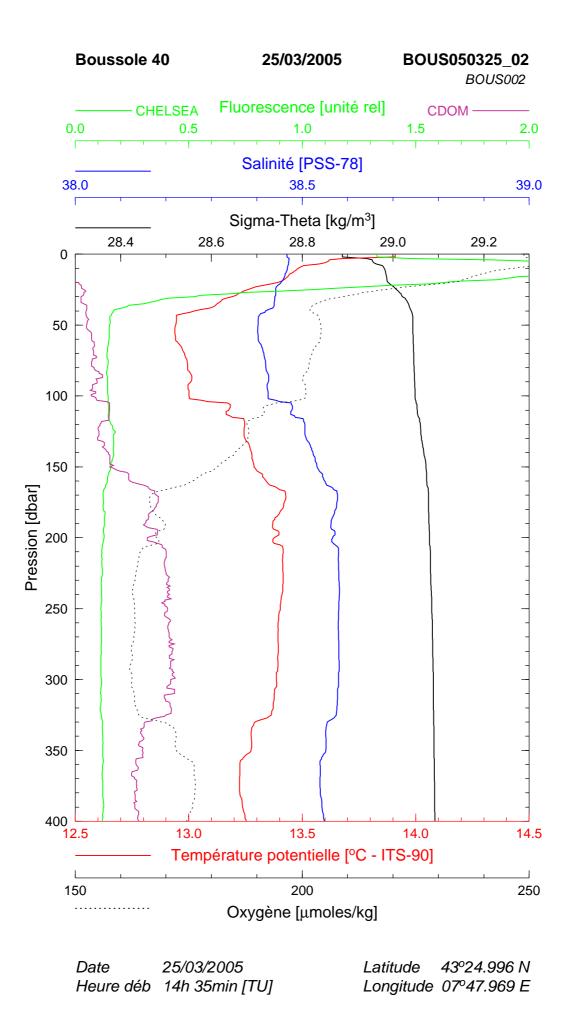
Figure 2. Calculated swath paths for MERIS (Esov software) above BOUSSOLE site for 24, 25 and 26 March 2005.

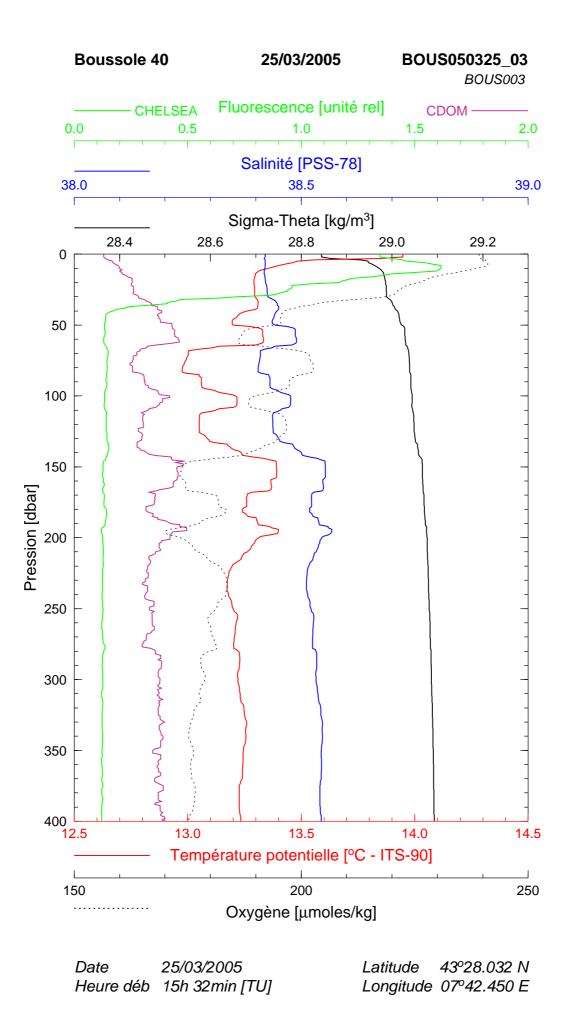
Appendix

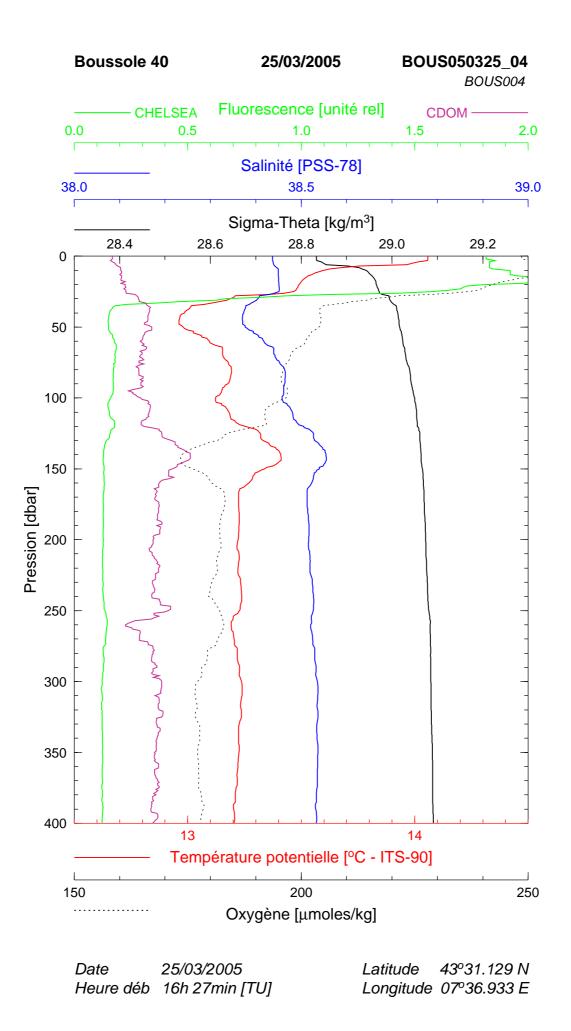
10 SSAy Clouds Quantity (#58) Wind dir. Amm. Tension Tail Twatent Sea Sead	Profile names	Π	CTD		Start Time		×		-	tude	Other sensors	s Their cast Start/Finish	Start/Finish		H	H	_			_			H		_
Web Field F	(file ext: ".raw") (file extension: ".raw") satellite overpass GMT (hour.min) (min.sec) (meter) (D	satellite overpass GMT (hour.min) (min.sec) (meter)	GMT (hour.min) (min.sec) (meter)	GMT (hour.min) (min.sec) (meter)	(meter)		o	(Degree) (Minute)	_	se) (Minute)				Sky	Clouds Q	Quantity (#/8) V	Wind speed V	Wind dir. Atn		_	ility Tair	T water S	Sea Swell he	eight Swell dir.	. White horses
MEL Towered Inc. To																									
CMRE1 Tau atmos. 09.27 covered circls 4 0 1			· · · · · · ·	· · · ·		•	÷			•							F5-F6				_				yes
CMRE1 Tauatmos, 0927 covered orices 4 0 1<							_																		
CIMEL2 Tauatmos, 10:19 0:0001ed 00001ed dirus 4 1	09:25 03:00 43	03:00	03:00	03:00		43	43	22.000	2 00C	54.000	CIMEL 1	Tau atmos.	09:27	covered	cirrus	4									
	10:07 03:00 43	03:00	03:00	03:00		43	43	22.000	2 000	54.000	CIMEL 2	Tau atmos.	10:10	covered	cirrus	4									
Image: constraint of the control of the con	08:00 43	08:00 43	08:00 43	08:00 43	43			22	22.000 7	54.000	CIMEL 3	Tau atmos.	10:19	covered	cirrus	4									
CMFL4 Tau atmost Elemental arge cirrue 5 4 km 55 10191 86 wory good 14.0 converted admin CMFL4 Tau atmost 11:30 converted agre cirrue 5 4 km 55 10191 86 wory good 14.0 calm CMFL5 Tau atmost 11:30 converted agre cirrue 5 4 km 55 10191 86 wory good 14.0 calm Secchi disk 1 turbidity 11:52 converted agre cirrue 5 4 km 75 10165 81 wory good 13.1 13.0 calm Secchi disk 1 turbidity 11:52 converted agre cirrue 5 4 km 105 91 90 90 91	10:42 03:00	10:42 03:00	03:00	03:00																					
The control Covered Ingredintis 5 4 km 55 10131 66 Very good 14.0 7 calm CMEL 4 Tuu atmos. 11.30 covered Ingredintis 5 4 km 55 10131 160 Very good 14.0 7 calm CMEL 5 Tuu atmos. 11.45 covered Ingredintis 5 4 km 75 1016.5 68 Very good 13.0 1	05:00 220 43	11:00 05:00 220 43	05:00 220 43	05:00 220 43	220 43	43		21.997	7 795	53.898					rge cirrus	5	4 kn	55	1019.1	very		Ċ		-	no
CMFL4 Tunnet Titted Respond Hold Bigs cirrus 5 Hold Figs	11:11 05:00 220 43	11:11 05:00 220 43	05:00 220 43	05:00 220 43	220 43	43	_	22.1	22.069 7	53.682					rge cirrus	5	4 kn	55	1019.1	-		Ü			no
CIMEL 4 Tuatmos, 11:30 covered lage cirrus, 5 covered lage cirrus, 5 covered lage cirrus, 5 covered lage cirrus, 5 covered lage cirrus, 6 covered lage cirrus, 7 covered lage cirrus, 8 d in	05:00 220 43	11:22 05:00 220 43	05:00 220 43	05:00 220 43	220 43	43	_	N,	22.126 7	53.446					rge cirrus	5	4 kn	55	1019.1	-		Ü		-	no
CMRL5 Tuu timos, Involuty,	11:25 05:00 43	11:25 05:00 43	05:00 43	05:00 43	43			ß	22.000 7	54.000		Tau atmos.	11:30		rge cirrus	5									
CutRLE5 Turbuity 11:45 covered Ingro circles 5 10 11:35	25/03/2005 bou250305black2 03:00 11:37 03:00	11:37			03:00																				
Secchidikit Intedity Intedity Intedity Intedity Intedity Intedity Intedity Intedity Intedity Integrenting Integrenting <thintegrenting< th=""> <thintegrenting< th=""></thintegrenting<></thintegrenting<>	03:00 43	03:00 43	03:00 43	03:00 43	43	-	-	ьí.	22.000 7	54.000	CIMEL 5	Tau atmos.	11:45		rge cirrus	5									
Image: conserted Term Term Term Term Set Set </td <td>11:50 02:00 7 43 2</td> <td>02:00 7 43</td> <td>02:00 7 43</td> <td>02:00 7 43</td> <td>7 43</td> <td>-</td> <td>-</td> <td>n.</td> <td>22.000 7</td> <td>54.000</td> <td>Secchi disk 1</td> <td>turbidity</td> <td>11:52</td> <td></td> <td>rge cirrus</td> <td>5</td> <td></td> <td></td> <td></td> <td></td> <td></td> <td></td> <td></td> <td></td> <td></td>	11:50 02:00 7 43 2	02:00 7 43	02:00 7 43	02:00 7 43	7 43	-	-	n.	22.000 7	54.000	Secchi disk 1	turbidity	11:52		rge cirrus	5									
Covered Ingredintial 8 2 (N174) 88 NV07 pood (131) 14.0 c adm covered Ingredintial 8 6 (N) 116 1166 91 NV07 pood (131) 14.0 c adm covered Ingredintial 8 6 (N) 116 1166 91 NV07 pood (131) 14.0 c adm covered Ingredintial 8 5 (N) 103 1017.0 91 p (NY pood (131) 14.0 c adm covered Ingredintial 8 5 (N) 103 1017.0 91 p (NY pood (131) 13.0 c adm covered Intro 17 7 6 (N) 103 1017.0 93 p (NY pood (131) 13.0 c adm grav/covered Cu+Ci. 7 7 6 (N) 1011 93 p (N) 13.0 c adm grav/covered Cu+Ci. 8 7 (N) 1011 103 g (N) 13.0 13.0 c adm grav/co	12:30 29:00 400 43	12:30 29:00 400 43	12:30 29:00 400 43	29:00 400 43	400 43	43	-	- 5	22.056 7	53.802					rge cirrus	7	4 kn	75	1018.5	very		_		c	ou
Image: Conserted Barge cirrus B 6 kin 108 010.66 91 wory good 134 141 0 0 coverted large cirrus B 9 kin 93 wory good 133 141 0 calim coverted large cirrus B 9 kin 93 1016.6 63 wory good 133 141 133 141 calim coverted large cirrus B 5 kin 101 93 wory good 133 141 139 calim grav/coverted Cut+Ci. 7 6 kin 44 1011.5 93 900 131 135 calim grav/coverted Cut+Ci. 7 6 kin 261 1010 93 900 131 135 calim grav/coverted Cut+Ci. 7 7 kin 261 1010 93 900 131 135 calim grav/coverted Cut+Ci. 8 101 <	CTDBOUS002 14:35 24:00 400 43 2	14:35 24:00 400 43	14:35 24:00 400 43	24:00 400 43	400 43	43	_	÷.	24.996 7	53.969					rge cirrus	8	2 kn	92	1017.4	very		_		c	ou
Covered Ingredintial 8 6/m 115 010.16.6 81 wery good 134.1	15:32 25:00 400 43	15:32 25:00 400 43	15:32 25:00 400 43	25:00 400 43	400 43	43		ö	32 7	42.450					rge cirrus	8	4 kn	108	1016.9						no
Covered Ingredictions 8 91016.5 88 Netry good 134 10 covered Ingredictions 8 9101.6 91 9101.6 91 9101.0	16:27 25:00 400 43	16:27 25:00 400 43	16:27 25:00 400 43	25:00 400 43	400 43	43		-	29 7	36.933					rge cirrus	8	6 kn	115	1016.6					-	ou
covered Iarge cirris B 5 kn 103 1017.0 91 Wery good 129 138 caim main	17:24 24:00 400 43	17:24 24:00 400 43	17:24 24:00 400 43	24:00 400 43	400 43	43	_	0	23 7	30.944					rge cirrus	8	9 kn	98	1016.5	-					no
gay/covered Cu + Cl. 6 12 kn 44 10115 93 good 13.1 13.8 calm gay/covered Cu + Cl. 7 6 kn 42 10115 93 good 13.1 13.8 calm gay/covered Cu + Cl. 7 7 kn 96 100.01 93 good 13.1 13.5 calm gay/covered Cu + Cl. 7 7 kn 96 100.01 133 13.3 13.3 13.3 13.3 13.3 13.4 13.7 13 calm gay/covered Cu + Cl. 8 7 kn 101 100.9 92 good 13.1 13.5 calm gay/covered Cu + Cl. 8 8 kn 261 100.66 92 good 13.1 13.2 14.0 calm gay/covered Cu + Cl. 8 8 kn 261 100.66 92 good 13.3 14.0 calm gay/covered	CTDBOUS006 1 18:23 26:00 400 43 3	18:23 26:00 400 43	18:23 26:00 400 43	26:00 400 43	400 43	43	-	7.	37.523 7	24.949					rge cirrus	8	5 kn	103	1017.0	very		_		c	ou
Temp Temp <th< td=""><td></td><td></td><td></td><td></td><td></td><td></td><td></td><td></td><td></td><td></td><td></td><td></td><td></td><td></td><td></td><td></td><td></td><td></td><td></td><td></td><td></td><td></td><td></td><td></td><td></td></th<>																									
gray/covered Cu+Cl: 7 6/m 42 1011.5 30 good 131.1 13.6 calm gray/covered Cu+Cl: 7	09:02 32:00 400 43	09:02 32:00 400 43	09:02 32:00 400 43	32:00 400 43	400 43	43		2	22.056 7	53.924			5		Cu. + Ci.	9	12 kn	44	1011.5		-	_			no
Temp Temp Set 1011 33 good 131 135 calm gray/covered Cu+Ci 8 7 kn 101 1009 33 good 131 135 calm gray/covered Cu+Ci 8 7 kn 101 10099 93 good 131 131 130 calm gray/covered Cu+Ci 8 5 kn 261 10066 91 93 132 14.0 calm gray/covered Cu+Ci 8 5 kn 278 10066 92 9004 133 calm gray/covered U+Ci 8 5 kn 278 10066 92 9004 133 calm gray/covered U+Ci 8 5 kn 278 10066 92 9004 133 calm gray/covered U+Ci 8 5 kn 278 10066 92 9004 133 calm	12:38 30:00 400 43	12:38 30:00 400 43	12:38 30:00 400 43	30:00 400 43	400 43	43	_	2	22.045 7	54.006			5		Cu. + Ci.	7	6 kn	42	1011.5	_	-	-		-	no
grav/covered Cu-tcl: 8 7 kn 101 1009 92 good 133 13.9 calm grav/covered Cu-tcl: 8 8 kn 261 1006 91 900d 133 13.9 calm grav/covered Cu-tcl: 8 8 kn 261 1006 91 900d 133 14.0 calm grav/covered Cu-tcl: 8 5 kn 278 10066 92 900d 133 calm grav/covered Cu-tcl: 8 5 kn 278 10066 92 900d 133 calm grav/covered Cu-tcl: 8 5 kn 278 10066 92 900d 133 calm grav/covered Cu-tcl: 8 5 kn 278 10066 92 900d 133 calm	15:31 25:00 400	15:31 25:00 400	15:31 25:00 400	25:00 400	400		43	28.030	730 7	42.423			5		Cu. + Ci.	7	7 kn	96	1010.1		-				no
66 Cu + Ci 8 8/m 261 1006.6 91 good 13.2 14.0 calm 8 gay/covered Cu + Ci 8 5/m 278 1006.6 92 good 13.3 calm 8 gay/covered Cu + Ci 8 5/m 278 1006.6 92 good 13.3 calm 8 gay/covered Cu + Ci 8 5/m 278 1006.6 92 good 13.3 calm 1 gay/covered Cu + Ci 8 5/m 278 1006.6 92 good 13.3 calm 1 gay/covered Cu + Ci 8 5/m 278 1006.6 92 good 13.3 calm	CTDBOUS010 16:56 26:00 400 43 3	16:56 26:00 400 43	16:56 26:00 400 43	26:00 400 43	400 43	43		4	34.031 7	31.029			5		Cu. + Ci.	8	7 kn	101	1009.9			_		-	no
56 Pay/covered Cu + Ci 8 8 km 261 1006.6 91 good 132 14.0 cafm 8 100 100.6 91 900d 132 14.0 cafm 8 5 100 279 100.66 92 900d 133 cafm 8 7 7 100.66 92 900d 133 cafm 9 7 7 100.66 92 900d 133 cafm 10 7 100.66 92 900d 133 cafm 11 7 7 100.66 92 900d 133 cafm 13 7 5 7 7 100.66 92 900d 133 cafm																									
8 278 1006.6 92 900d 13.3 calm 8 9 5 5 778 1006.6 92 900d 13.3 calm 8 9 5 7 78 1006.6 92 900d 13.3 calm 13 9 5 7 78 1006.6 92 900d 13.3 calm 11 9 5 7 78 1006.6 92 900d 13.3 calm	CTDBOUS011 12:10 30:00 400 43 2	1 12:10 30:00 400 43	1 12:10 30:00 400 43	30:00 400 43	400 43	43	-	¢.	22.130 7	54.126			ŝ		Cu. + Ci.	8	8 kn	261	1006.6	_	-	_		-	ou
8 9 5 km 278 1006.6 92 2004 13.3 calm 1 gray/covered U + GL 8 5 km 278 1006.6 92 good 13.3 calm 1 gray/covered U + GL 8 5 km 276 1006.6 92 good 13.3 calm 1 gray/covered C u + GL 8 5 km 276 1006.6 92 good 13.3 calm	09:28	82:60	09:28		03:00			1																	
8 gay/covered Cu + Ci 8 5 kn 278 1006.6 92 good 13.3 calm of a gay covered Cu + Ci 8 5 kn 278 1006.6 92 good 13.3 calm calm calm calm a good 13.3 calm calm a good 13.3 calm calm a good 13.3 cal	bou270305A 09:52 04:45 180 43 22	09:52 04:45 180 43	04:45 180 43	04:45 180 43	180 43	43	-	- 1	22.271 7	54.008			ŝ		Cu. + Ci.	8	5 kn	278	1006.6	_	-	Ö		-	ou
grav/covered Cu. + Ci. 8 5 kn 278 1006.6 92 goad 133 calm	10:03 04:20 170 43	10:03 04:20 170 43	04:20 170 43	04:20 170 43	170 43	43	_	22.330	330 7	53.918			5		Cu. + Ci.	8	5 kn	278	1006.6	-	-	Ö		c	ou
	bou270305C 10:13 04:30 180 43	bou270305C 10:13 04:30 180 43	04:30 180 43	04:30 180 43	180 43	43	-	3	22.440 7	53.861			0.		Cu. + Ci.	8	5 kn	278	1006.6	_		ö		-	no
	bou270305black4 03:00 03:00	10:30			03:00																				

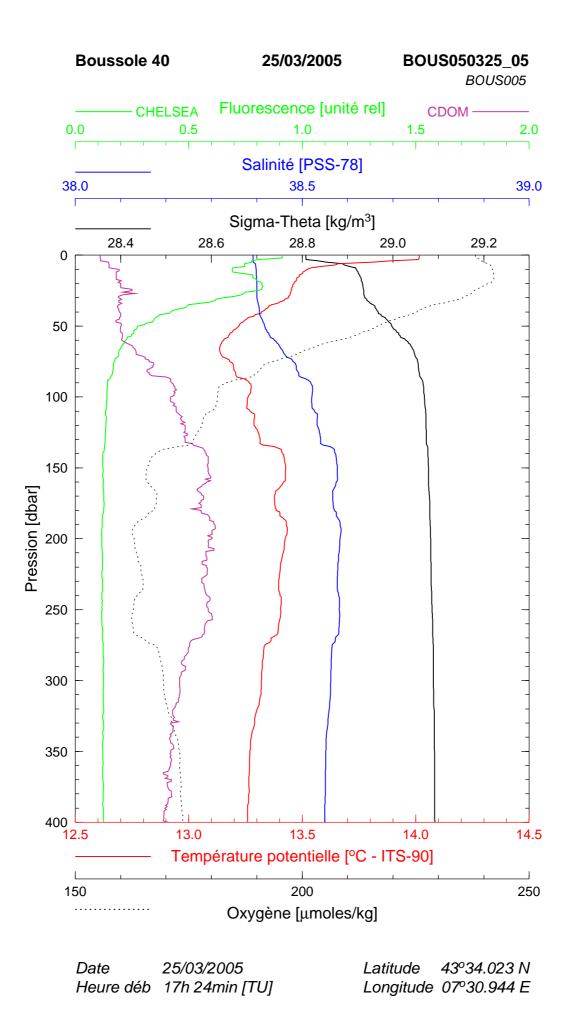


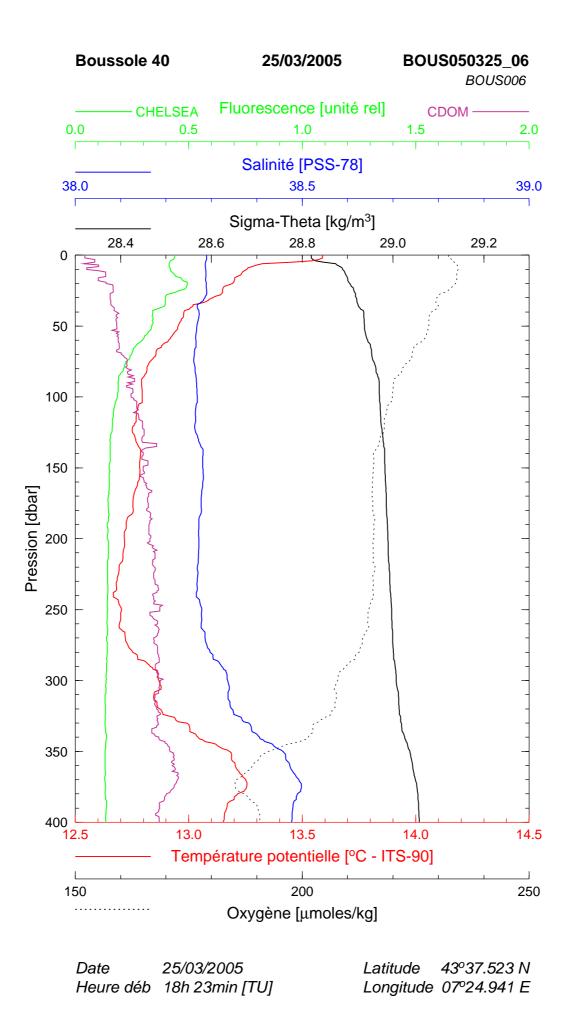


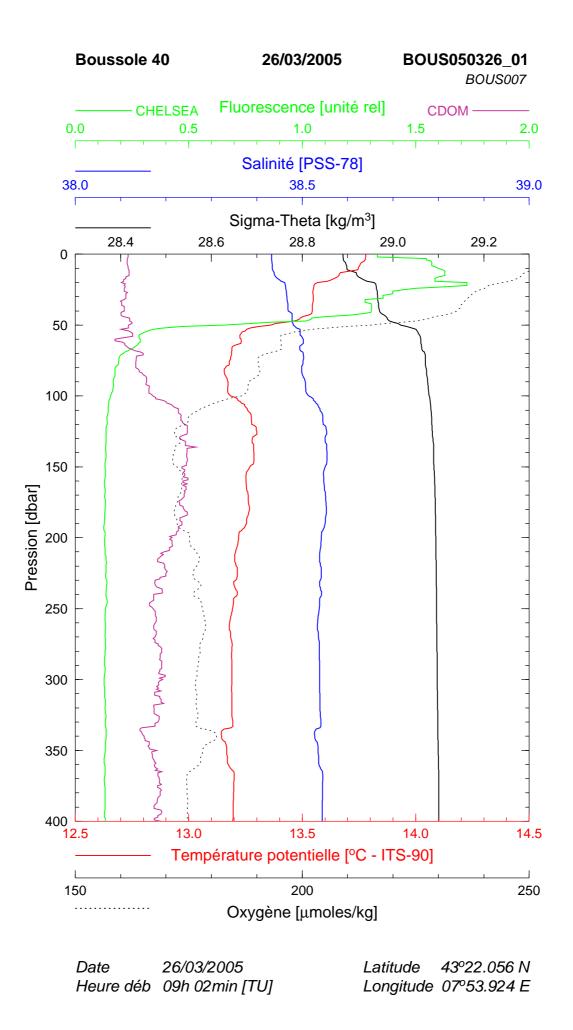















Longitude 07°54.006 E

